


Weather Observations from Greenland 1958-2021

- Observational Data with Description

DMI Report 22-08 11 July 2022

By Caroline Drost Jensen (ed)





Colophon

Serial title DMI Report 22-08

Title Weather Observations from Greenland 1958-

2021

Subtitle - Observational Data with Description

Author(s) Caroline Drost Jensen (ed)

Other contributors Bent Vraa Jørgensen, Claus Kern-Hansen, Ellen

Vaarby Laursen, John Cappelen, Laust Boas, Lone Seir Carstensen, Peter Grunnet Wang

Responsible institution Danish Meteorological Institute (DMI)

Language English

Keywords Greenland, weather observations, wind,

temperature, cloud cover, air pressureFejl!

Ukendt betegnelse for dokumentegenskab.,
humidity, precipitation,1958-2021, Greenland

dataset, quality control

URL https://www.dmi.dk/publikationer/

Digital ISBN

ISSN 2445-9127 (online)

Version 11 July 2022

Website www.dmi.dk

Copyright Application and publication of data is allowed

with proper reference and acknowledgment

i



Content

1	Abstract	1
2	Resume	
3	Introduction	
4	Data Description	2
5	Data Format and Description of Meteorological Parameters	7
	5.1 Measuring Techniques and Homogeneity	
	5.2 General Information about Accumulated Precipitation	g
	5.2.1 Automatic Precipitation Measurement	10
	5.2.2 Manual Precipitation Measurements	10
6	References	11
7	Previous Reports	11
Apr	ppendix 1 – Station Details	12



1 Abstract

The purpose of this report is to present DMI weather observations from Greenland in the period 1958-2021, which are accessible to the public. Data series from 91 stations are attached as separate files.

2 Resume

Formålet med denne rapport er at præsentere DMI vejrobservationer fra Grønland i perioden 1958-2020, som er tilgængelige for offentligheden. Dataserier fra 91 stationer er vedhæftede som separate filer.

3 Introduction

The Danish Meteorological Institute has previously published a series of DMI Technical Reports, the latest Technical Report 11-10 [1], which contains a description of Greenlandic weather observations from 1958 to 2010. Large parts of this data set have primarily been used for research and educational purposes and as background for data analysis regarding climatological standard normals 1961-1990 from Greenland (DMI Technical Report 00-18 [2]). Furthermore, it was used for the DMI historical climate data collection – Greenland (latest report DMI Technical Report 21-04 [3]).

By publishing DMI Technical Report 11-15 [4], the Greenlandic weather observation data sets from 1958-2010 became accessible to the public for the first time.

At the same time, a comprehensive quality control was applied to the entire dataset and erroneous data were removed. This quality control is described in DMI Technical Report 11-16 [5]. It must be stressed that the data series in question have not been tested for homogeneity nor homogenized.

The new procedure introduced in DMI Technical Reports 11-15 and 11-16 was followed by updates every year since the latest DMI Technical Reports 14-08 with data up to 2013 [6].

In 2014, DMI introduced a new data structure, which meant that data from 2014 and onwards were processed in a new format. DMI Technical Report 14-08, with data up to 2013, thus only contains data in the "old" data format. The "new" data format was for the first time introduced in DMI Technical Report 15-08 [7].

In 2021, extra quality control of data from 1958-2013 was carried out as part of the preparation of the climatological standard normals 1991-2020 [8]. Therefore, data from 1958-2021 now have the same format as data from 2014-2021. This means that the previous distinction between an "old" and "new" data format presented in DMI Report 21-08 [9] is the last report containing this distinction. Furthermore, depth of snow is not included in this report. Therefore, go to DMI Report 21-08 [9] for snow data.

This DMI report presents data in the same data format from 1958-2021. The data series have variable lengths and characteristics depending on the type of station, parameter, and location, along with other factors. 91 Greenlandic stations with up to 17 meteorological parameters are included in the data set.

A similar report with weather observations from Tórshavn, The Faroe Islands 1953-2021, can be found under the name DMI Report 22-09 [10].



4 Data Description

Synoptic stations in Greenland have been operated with different degrees of automation over time, which has influenced the way parameters are observed and the quality of the data series. Furthermore, some stations in remote areas are unmanned, meaning that maintenance and calibration often are done at long intervals (at least a year).

All stations included in the dataset are synoptic stations except seven manual precipitation stations, see below. All over the world, synoptic stations (or SYNOP-stations) follow in at least a 3-hour interval (00, 03, 06, 09, 12, 15, 18, and 21 hours UTC). Since 1996, Greenland stations (not all from 1996) started with 1-hour observations (every hour UTC). Recently some stations also started with observations every 10 minutes, but this report only includes hourly observations. Synoptic stations always follow the same guidelines. In the attached file *data series overview 14-08.pdf* it is indicated, which DMI Greenlandic observations are 3-hourly or 1-hourly.

A synoptic station should observe standard weather parameters such as cloud cover, visibility, snow cover, air temperature, relative humidity, wind, air pressure, and precipitation. The selected parameters in the DMI Greenlandic data sets are provided in Table 1 and

Table 2.

All station identifiers consist of 6 digits, i.e. 425000 for Nuuk.

Out of seven manual precipitation stations in Greenland, six stations are still in operation. 34250 Nuuk was closed on 1 September 2012.

Except for 34231 Mitt. Kangerlussuaq, the manual precipitation stations in operation observe precipitation at 12:00 UTC, covering the previous 24 hours. 34231 Mitt. Kangerlussuaq observe precipitation at 18:00 UTC. 34250 Nuuk observed precipitation at 21:00 UTC.

A manual precipitation station only measures daily accumulated precipitation (observations from manual precipitation stations can cover more than 24 hours; i.e. 48, 72, 120, etc. if precipitation measurements are accumulated over several days). The parameters in the daily precipitation data sets are provided in Table 2.

The national station identifiers of the manual precipitation stations in Greenland consist of 5 digits, always starting with 34. In the new data format, "50" is added to the station identifier making the station identifier 7 digits in all, i.e. 3423450 for Sisimiut.

As seen in Figure 1 and Figure 2, the stations are scattered across Greenland, although most stations are located in the more populated southern part of Greenland. Furthermore, most stations are coastal or near-coastal stations, and only a few stations are located on the ice cap. The stations and their coordinates are listed in Appendix 1 – Station Details.

The lengths of the data series vary significantly between stations depending on the location and the type of station.

The previous report 21-08 is characterized by a division of the data series into two parts. One part includes data from 1958-2013, which was called the "old" data series. The other part covers data from 2014-present, which was called the "new" data. Please notice that compared to earlier published datasets, minor changes



may be found. This can be related to the ongoing quality control of data. For more information please see DMI-Report 21-08 [9].



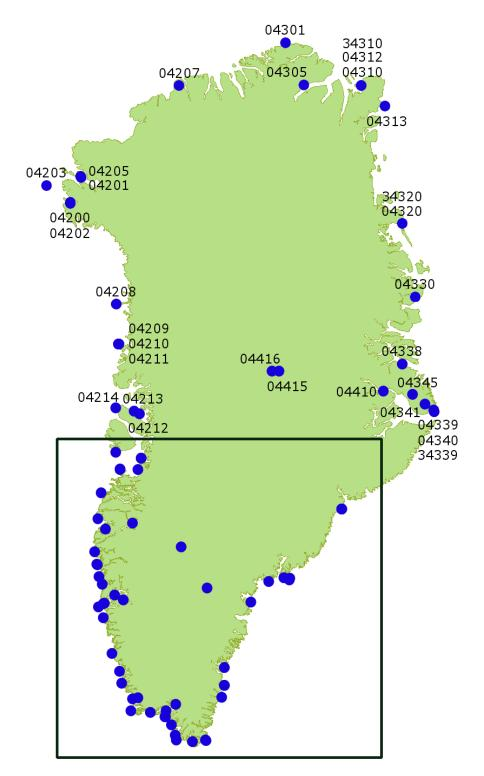


Figure 1: Station positions in Greenland. The black square around southern Greenland can be viewed in more detail in Figure 1 along with additional information about the stations. (Map by M. Scharling).



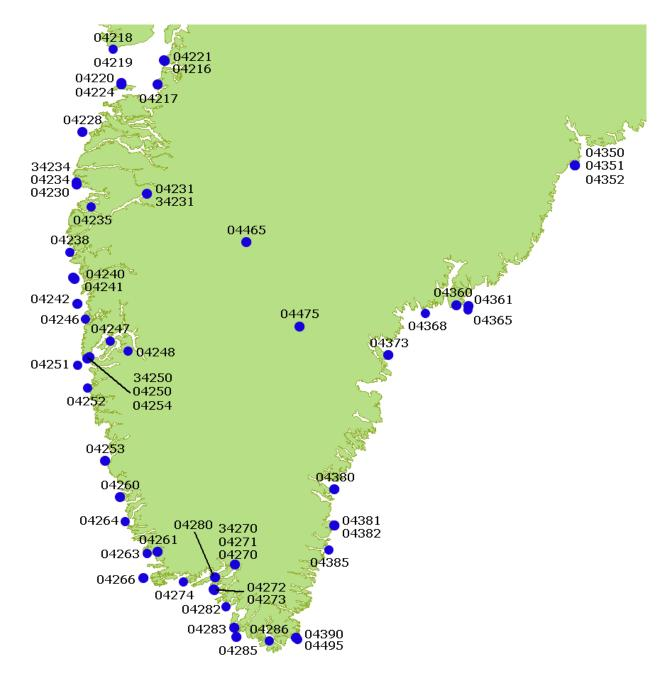


Figure 2: Station positions in southern Greenland. See Figure 1 for a complete map of Greenland. The official WMO station identifiers for Greenland consist of 5 digits "04xxx". On the map, the station identifiers "04xxx" are used. The national station identifiers for manual precipitation stations in Greenland consist of 5 digits "34xxxx", which is also used on the map. In the data sets, "00" is added to all station identifiers, so they consist of 6 digits i.e. 425000 for Nuuk. Concerning the national station identifiers, "50" is added, so they consist of 7 digits, i.e. 3423450 for Sisimiut. (Map by M. Scharling).



Types of weather stations:

- V98 (Weather Station 1998); 8 stations) is an automatic station with hourly data (basically 10-minute data) for all temperature parameters (101,112,113,122,123), relative humidity (201), all wind parameters (301,305,365,371; six stations), atmospheric air pressure (401), sunshine duration (504; six stations), radiation (550, six stations), precipitation (601,603,609; five stations) and cloud cover (801; six stations). Sampling continuously.
- SAVS (Semi-Automatic Weather Station; airports; 18 stations) is a semi-automatic station with hourly data for dry-bulb and mean temperature (101), 12 hours maximum or minimum temperatures (113,123), relative humidity (201), atmospheric air pressure (401), all wind parameters (301,305, 365, 371), precipitation (603, one station; Mitt. Kangerlussuaq (Hellman rain gauge) up to 31 March 31 2016, and (609 one station; Mitt. Kangerlussuaq (Hellman rain gauge) from 1 April 2016 23 May 2017) and cloud cover (801; 12 stations). Sampling continuously.
- GIWS (Greenland Isolated Weather Station; 15 stations) is an automatic station with hourly data for drybulb temperature (101), relative humidity (201), wind speed, and –direction (301,365), and atmospheric air pressure (401). Sampling 10 minutes every hour.
- ARGOS (Worldwide tracking and environmental monitoring by satellite ARGOS; 1 station) is an automatic station with 3-hourly data for dry-bulb temperature (101), relative humidity (201), wind speed, and direction (301,365), and atmospheric air pressure at station level. Sampling 10 minutes every hour.
- Hellman (Hellman rain gauge; 6 stations are manually operated precipitation stations with 24-hourly data of accumulated precipitation (601).



5 Data Format and Description of Meteorological Parameters

The data series are available as CSV files (semicolon separated) and are found in one ZIP compressed file *DMIRep22-08_1958_2021.zip* attached to this report. The time stamps are given in UTC. Each meteorological parameter in the CSV files has a header, which is described in Table 1 and Table 2.

5.1 Measuring Techniques and Homogeneity

The time series included in this report go back to 1958. During this time, measuring techniques may have changed, which may affect the meteorological parameters. Examples include changes in the number of observations during the day or changes in the computing of the observations themselves (e.g. observation from minute = 0 or mean value during several observations from the last hour). This information is important to keep in mind when assessing the homogeneity of the data series. It must be stressed that the data series provided in this report have not been tested for homogeneity nor homogenized.

Table 1: Description of meteorological parameters. The data resolution ranges from 1 to 24 hours. All parameters are provided with one decimal precision except 201, 365, 371, 550, and 801.

Parameter	Description
Station	6-digit station number in the format '4xxx00'
Year	Year of observation
Month	Month of observation
Day	Day of observation
Hour (UTC)	Hour of observation (UTC)
101	Mean air temperature (°C; 2 meters above ground). 1958-2013: Mean dry-bulb temperature observed minute = 0. Time resolution: 1, 3, or more hours. From 2014: Mean air temperature. If not available, dry-bulb temperature (°C); minute = 0. If not available, dry-bulb temperature (°C) observed minute = 0. Time resolution 1 or 3 hours. 1 hour: V98, SAVS, GIWS. 3 hours: Summit (ARGOS)
112	Absolute maximum temperature (°C; 2 meters above ground). Absolute maximum temperature last hour. V98. Parameter exists from 2014 and onwards.
113	Absolute maximum temperature (°C; 2 meters above ground). 1958-2013: Observation period depends on the interval of the SYNOP time intervals, normally 12 hours at 06:00 and 18:00 UTC. From 2014: Absolute maximum temperature last 12 hours. V98, SAVS.
122	Absolute minimum temperature (°C; 2 meters above ground). Absolute minimum temperature last hour. V98. Data exists from 2014 and onwards.
123	Absolute minimum temperature (°C; 2 meters above ground). 1958-2013: Observation period depends on the interval of SYNOP time intervals, normally every 12 hours at 06:00 and 18:00 UTC. From 2014: Absolute minimum temperature last 12 hours. V98, SAVS.
201*	Mean relative humidity (%). 1958-2013: Observed minute = 0. Time resolution 1, 3, or more hours. From 2014: Mean of relative humidity last hour. If not available, relative humidity observed minute = 0. Time resolution 1, 3, or more hours. 1 hour: V98, SAVS, GIWS. 3 hours: Summit (ARGOS)
301	Mean wind speed (m/s; 10 meters above ground). 1958-2013: Mean wind speed over the 10-minute period preceding the observation From 2014: Observed last 10 minutes; minute = 0. Time resolution 1 or 3 hours. 1



Parameter	Description
	hour: V98, SAVS, GIWS. 3 hours: Summit (ARGOS)
305	Highest 3 sec. wind speed (m/s; 10 meters above ground) last hour. If not available, highest 3 sec. wind speed (m/s) observed last 10 minutes V98, SAVS, GIWS). Data exists from 2014 and onwards.
365	Mean wind direction (degrees). 1958-2013: Mean wind direction over the 10-minute period preceding the observation. In 1 or 10-degree intervals. 0 applies to calms. 990 applies to variable wind directions. From 2014: Mean wind direction (degrees; 10 meters above ground) observed last 10 minutes.; minute = 0. 0 applies to calms. Time resolution 1 hour: V98, SAVS, GIWS. 3 hours: Summit (ARGOS).
371	Mean wind direction (degrees; 10 meters above ground). Mean of wind direction last hour. If not available, mean wind direction (degrees) observed last 10 minutes. 0 applies to calms. Time resolution 1 or 3 hours. 1 hour: V98, SAVS, GIWS. 3 hours: Summit (ARGOS).
401	Air pressure (hPa) at mean sea level. 1958-2013: Time resolution 1, 3, or more hours. From 2014: Time resolution 1 hours; minute = 0. V98, SAVS, GIWS.
504	Accumulated sunshine duration (hours) last hour. Six stations, V98: Aasiaat, Nuuk, Narsarsuaq Radiosonde, Tasiilaq, Ittoqqoortoormiit, Danmarkshavn** Data exists from 2014 and onwards.
550	Mean incoming (global) radiation (W/m²) last hour. Six stations, V98: Aasiaat, Nuuk, Narsarsuaq Radiosonde, Tasiilaq, Ittoqqoortoormiit, Danmarkshavn. Data exists from 2014 and onwards.
601	Accumulated precipitation (mm; about 3 meters above ground) last hour. V98 ** Data exists from 2014 and onwards.
603	Accumulated precipitation (mm; about 3 meters above ground) last 12 hours. 1958-2013: 6 and 12 hours accumulated precipitation1 indicates more than 0 mm, but less than 0.1 mm. Normally, observations at 06:00 and 18:00 UTC cover 12 hours and observations at 00:00 and 12:00 UTC cover 6 hours. On rare occasions, rrr6 could also cover more than 12 hours. From 2014: Accumulated precipitation last 12 hours. V98***. One station; Hellman; Mitt. Kangerlussuag.
609	Accumulated precipitation (mm; about 3 meters above ground) last 24 hours. 1958-2013: 6 and 12 hours accumulated precipitation (0.1 mm)1 indicates more than 0 mm, but less than 0.1 mm. Normally 06:00 and 18:00 UTC cover 12 hours; 00:00 and 12:00 UTC cover 6 hours. On rare occasions, rrr6 could also cover more than 12 hours. From 2014: Accumulated precipitation last 24 hours. V98**. One station; Hellman; Mitt. Kangerlussuaq.
801	Cloud cover (% or octas). 1958-2013: Cloud cover in octas (0/8 clear sky, 8/8 overcast). 9 apply to obscured sky, due to fog or heavy snow, and therefore no available observation**** From 2014: Cloud cover in, % minute = 0. Observations of obscured sky are converted to overcast if possible using additional weather information, otherwise cloud cover is missing. Six stations. V98; Aasiaat, Nuuk, Qaqortoq, Tasiilaq, Ittoqqoortoormiit, Danmarkshavn. Twelve stations; SAVS; Mitt. Upernavik, Mitt. Quarsut, Mitt. Ilulissat, Mitt. Aasiaat, Mitt. Kangerlussuaq, Mitt. Sisimiut, Mitt. Maniitsoq, Mitt. Nuuk, Mitt. Paamiut, Mitt. Narsarsuaq, Mitt. Kulusuk, Mitt. Nerlerit Inaat.****

^{*} Relative humidity: In periods, it is evident that different instruments and calibrations characterize the relative humidity at some stations in Greenland. These periods are not excluded in the data series, but care



should be taken when using the data in these periods. Some relative humidity values above 100% are changed (not excluded) to 100%, when it was evident, that this was OK.

- ** Six V98 pyranometers have permanent problems with the calculation of sunshine duration: Aasiaat, Nuuk, Narsarsuaq Radiosonde, Danmarkshavn, Ittoqqoortoormiit, and Tasiilaq. For that reason, data is permanently excluded.
- *** Occasionally, the V98 automatic rain gauges in Greenland have technical problems. Stations with problems include Aasiaat, Nuuk, Qaqortoq, Ikerasassuaq and Tasiilaq. For that reason, precipitation data are excluded in periods.
- **** Nine SAVS ceilometers have permanent problems with the measurement of cloud cover (clear sky not reported): Mitt. Upernavik, Mitt. Ilulissat, Mitt. Aasiaat, Mitt. Sisimiut, Mitt. Maniitsoq, Mitt. Nuuk, Mitt. Paamiut, Mitt. Narsarsuaq and Mitt. Nerlerit Inaat (up to 1 August 2017/after 21 September 2018). For that reason, data is permanently excluded.

Table 2: Description of parameters in the 6 manual precipitation data series. The data resolution is 24 hours or more as indicated by pc. Data (601) is provided with one decimal precision.

Parameter	Description
Station	7-digit station number in the format '34xxx50'
Year	Year of observation
Month	Month of observation
Day	Day of observation
Hour (UTC)	Hour of observation (UTC)
601	24-hours (or more) accumulated precipitation (mm). Six stations; Hellman; Mitt. Kangerlussuaq, Mitt. Sisimiut, Mitt. Narsarsuaq, Station Nord, Danmarkshavn, Ittoqqortoormiit*
рс	Period covered in 601 (hours). Could be more than 24 hours i.e. 48, 76 hours, etc.

^{*} Six manual Hellman precipitation stations observe 24-hours accumulated precipitation, which results in 24-hour daily values (parameter 601). The manual precipitation stations include Mitt. Kangerlussuaq, Mitt. Sisimiut, Mitt. Narsarsuaq, Station Nord, Danmarkshavn, and Ittoqqoortoormiit; for more detail see Appendix 1 – Station Details. One SAVS station (Mitt. Kangerlussuaq) has observed 12 hours accumulated precipitation which has been reported as 12 hours values 6 and 18 UTC; parameter 603. In 2016, this practice changed to 24-hour accumulated precipitation giving 24-hours daily values; parameter 609. In 2017 the practice was changed again, so precipitation was reported as 24-hours daily values; parameter 601.

5.2 General Information about Accumulated Precipitation

The daily frequency of precipitation measurements from 1958 to 2021 has changed. Recent data consist of hourly precipitation measurements from some automatic synoptic stations, while older data consist of fewer precipitation measurements during the day. Some stations are even manually operated today. When calculating daily accumulated precipitation, it is important to keep these differences in mind.

DMI have calculated all derived values as accurately as possible, but in cases where the observations are odd (which could happen), the aim has been to do it in the best possible way to include as much precipitation as possible in the derived values.



Below is an explanation of important details regarding the calculation of accumulated precipitation from manual and automatic precipitation measurements (Paragraphs 5.2.1 and 5.2.2).

5.2.1 Automatic Precipitation Measurement

In general, the daily accumulated precipitation is calculated from 06:01 UTC the day in question to 06:00 UTC the next day.

To calculate i.e. daily accumulated precipitation from normally operated stations (all stations except manual precipitation stations) you cannot just add up the precipitation measurements at 0, 6, 12, and 18 hours UTC. Precipitation measurements at 00:00 and 12:00 UTC cover 6 hours, while precipitation measurements at 06:00 and 18:00 UTC cover 12 hours. This means that the precipitation measurements at 00:00 and 12:00 UTC are a part of the precipitation measurements at 06:00 and 18:00 UTC.

First, the accumulated precipitation from 06.00-18:00 UTC on the day in question is determined. If accumulated precipitation at 18:00 UTC exists (covering 12 hours), this value is used, otherwise, the accumulated precipitation at 12:00 UTC is used (covering 6 hours) is used. Then the accumulated precipitation from 18:00 UTC on the day in question – 06:00 UTC the next day is determined. If accumulated precipitation at 06:00 UTC the next day exists (covering 12 hours), this value is used, otherwise, the accumulated precipitation at 00:00 UTC (covering 6 hours) is used. The daily accumulated precipitation is thus the sum of the accumulated precipitation from 06:00-18:00 UTC and the accumulated precipitation from 18:00-06:00 UTC. The resulting accumulated precipitation amount belongs to the date of the first precipitation measurement included in the calculation.

The daily accumulated precipitation is, in most cases, calculated using accumulated precipitation at 06:00 and 18:00 UTC covering 12 hours. When this is not possible, the remaining precipitation measurements between 06:00-06:00 UTC are used. However, in rare cases that calculation method can be questioned:

For example, daily accumulated precipitation (14 April at 06:01 UTC - 15 April at 06:00 UTC = 3.2 mm) from station 421600, which is calculated using 14 April at 12:00 UTC = 2.0 mm (covering 12 hours because at that time the station only measured at 0, 12, 15, and 18 UTC) + 15 April at 18:00 UTC = 1.2 mm (covering 6 hours). 15 April at 00:00 UTC: missing accumulated precipitation and 15 April at 00:00 UTC: no observation. Even though the calculation of the derived daily accumulated precipitation could have been omitted, it has been calculated this way at DMI.

Some synoptic stations have automatic precipitation measurements, which means that data from 06 and 18 UTC (covering 12 hours) always is present. These measurements can be used to calculate the daily accumulated precipitation.

Recent data consist of hourly precipitation measurements (601), which can be used to calculate daily accumulated precipitation from 06:00 UTC the day in question to 06:00 UTC the next day. However, it is also possible to use the accumulated precipitation from 06:00-18:00 UTC (covering 12 hours) on the day in question (parameter 603) and the accumulated precipitation from 18:00 UTC on the day in question to 06:00 UTC the next day (covering 12 hours; parameter 603). The daily accumulated precipitation is then the sum of the accumulated precipitation from 06-18 UTC and the accumulated precipitation from 18:00-06:00 UTC. Parameter 609 can also be used, if it exists, to calculate daily accumulated precipitation from 06:00-06:00 UTC (covering 24 hours).

5.2.2 Manual Precipitation Measurements

Please note that there still exist manually operated rain gauges in Greenland. Manual precipitation stations can be recognized by the prefix "34" in the station number. Manual stations normally observe once a day at a specific time (not 06:00 UTC) covering 24 hours. Back in time, both 6 and 12 hours accumulated



precipitation occur in parameter rrr6 (18 and 24 hours on rare occasions). Older precipitation measurements (e.g. manual measurements with Hellman rain gauge) can be irregular and they can cover different periods.

6 References

- [1] L. S. Carstensen and B. V. Jørgensen, "Weather and Climate Data from Greenland 1958-2010 Dataset Available for Research and Educational Purposes.," Danish Meteorological Institute, Copenhagen, 2011.
- [2] J. Cappelen, B. V. Jørgensen, L. S. Stannius and R. S. Thomsen, "The Observed Climate of Greenland, 1958-99 - with Climatological Standard Normals, 1961-90.," Danish Meteorological Institute, Copenhagen, 2001.
- [3] J. Cappelen (ed), "Greenland DMI Historical Climate Data Collection 1873-2020," Danish Meteorological Institute, Copenhagen, 2021.
- [4] L. a. W. P. G. Boas, "Weather and Climate Data from Greenland 1958-2010 Observation Data with Description.," Danish Meteorological Institute, Copenhagen, 2011.
- [5] L. Boas and P. G. Wang, "Quality Control of Greenlandic Weather and Climate Data Series 1958-2010 Supplement to Technical Report 11-15," Danish Meteorological Institute, Copenhagen, 2011.
- [6] J. Cappelen (ed), "Weather Observations from Greenland 1958-2013. Observation Data with Description.," Danish Meteorological Institute, Copenhagen, 2014.
- [7] J. Cappelen (ed), "Weather Observations from Greenland 1958-2014. Observation Data with Description.," Danish Meteorological Institute, Copenhagen, 2015.
- [8] J. Cappelen and C. D. Jensen, "Climatological Standard Normals 1991-2020 Greenland.," Danish Meteorological Institute, Copenhagen, 2021.
- [9] J. Cappelen (ed), "Weather Observations from Greenland 1958-2020 Observation Data with Description," Danish Meteorological Institute, Copenhagen, 2021.
- [10] J. Cappelen, "Weather Observations from Tórshavn 1953-2020," Danish Meteorological Institute, Copenhagen, 2021.

7 Previous Reports

Previous reports from the Danish Meteorological Institute can be found on: https://www.dmi.dk/publikationer/



Appendix 1 – Station Details

Table 3: Station details - Greenland. DMI: Danish Meteorological Institute. MIT: Mittarfeqarfiit (Greenland Airports) before GLV: Greenland Airport Authority. SLV: Denmark Airport Authority. USAF: US Air Force. GTO: Greenland's Technical Organization. LORAN: US Navigation system. ASIAQ: Greenland Survey.

Start Stop Degrees Minute Degrees Minute Degrees Minute M	Station number and name	Owner/type	Time of o	peration	Latitude N Longitude W			ude W	Elevation
Martic M			start	stop	degrees	minute	degrees	minute	m.a.s.
04202 Piturffik USAF 01-01-1974 27-11-2006 76 32 68 45 77 04203 Kitsissut DMI/GIWS 02-06-1980 76 38 73 00 11 04205 Qaanaaq DMI 02-01-1964 30-06-1980 77 29 69 12 14 04205 Mitt. Qaanaaq MIT/SAVS 30-08-2001 77 29 69 23 16 04207 Hall Land DMI 30-08-1982 06-09-2007 81 41 59 57 105 04208 Kitsissorsuit DMI/GIWS 10-09-1981 74 02 57 49 40 04209 Upernavik DMI 30-08-1984 26-09-1995 72 47 56 10 63 04210 Upernavik DMI 30-08-1984 26-09-1995 72 47 56 10 63 04210 Upernavik MIT/SAVS 25-10-2000 72 47 56 10 63 04210 Upernavik MIT/SAVS <th>04200 Dundas</th> <td></td> <td>01-01-1961</td> <td>31-08-1983</td> <td>76</td> <td>34</td> <td>68</td> <td>48</td> <td>21</td>	04200 Dundas		01-01-1961	31-08-1983	76	34	68	48	21
O4203 Kitsissut	04201 Qaanaaq	DMI	10-08-1995	13-10-2004	77	28	69	13	16
DMI 02-01-1964 30-06-1980 77 29 69 12 14	04202 Pituffik	USAF	01-01-1974	27-11-2006	76	32	68	45	77
04205 Mitt. Qaanaaq MIT/SAVS 30-08-2001 77 29 69 23 16 04207 Hall Land DMI 30-08-1982 06-09-2007 81 41 59 57 105 04208 Kitsissorsuit DMI/GIWS 10-09-1981 74 02 57 49 40 04209 Upernavik AWS DMI 30-08-1984 26-09-1995 72 47 56 10 63 04210 Upernavik DMI 08-09-1995 16-08-2004 72 47 56 10 63 04210 Upernavik MIT/SAVS 25-10-2000 72 47 56 10 120 04211 Mitt. Upernavik MIT/SAVS 25-10-2000 72 47 56 08 126 04212 Uummannaq DMI 01-01-1961 21-08-1989 70 40 52 07 39 04212 Uummannaq DMI 01-01-1961 31-08-1989 70 41 52 07 2 04213 Mitt. Qaarsut <	04203 Kitsissut	DMI/GIWS	02-06-1980		76	38	73	00	11
O4207 Hall Land	04205 Qaanaaq	DMI	02-01-1964	30-06-1980	77	29	69	12	14
DAI/GIWS DMI 30-08-1984 26-09-1995 72 47 56 10 63	04205 Mitt. Qaanaaq	MIT/SAVS	30-08-2001		77	29	69	23	16
DAIL 26-09-1995 72 47 56 10 63	04207 Hall Land	DMI	30-08-1982	06-09-2007	81	41	59	57	105
04210 Upernavik DMI 01-01-1958 28-01-1987 72 47 56 10 63 04210 Upernavik DMI 08-09-1995 16-08-2004 72 47 56 10 120 04211 Mitt. Upernavik MIT/SAVS 25-10-2000 72 47 56 08 126 04212 Uummannaq DMI 01-01-1961 21-08-1989 70 40 52 07 39 04212 Uummannaq Heli. MIT 23-01-2004 30-06-2006 70 41 52 07 2 04213 Mitt. Qaarsut DMI 23-11-2000 23-10-2005 70 44 52 42 88 04214 Qullitsat DMI/GIWS 01-02-2006 70 44 52 42 88 04214 Nuussuaq DMI/GIWS 18-09-1982 70 41 54 37 27 04217 Qasigiannguit DMI 01-01-1961 31-08-1992 69 13 51 03 39 04217 Qasig	04208 Kitsissorsuit	DMI/GIWS	10-09-1981		74	02	57	49	40
O4210 Upernavik DMI 08-09-1995 16-08-2004 72 47 56 10 120 O4211 Mitt. Upernavik MIT/SAVS 25-10-2000 72 47 56 08 126 O4212 Uummannaq DMI 01-01-1961 21-08-1989 70 40 52 07 39 O4212 Uummannaq Heli. MIT 23-01-2004 30-06-2006 70 41 52 07 2 O4213 Mitt. Qaarsut DMI 23-11-2000 23-10-2005 70 44 52 42 88 04214 Quilitsat DMI/GIWS 01-02-2006 70 44 52 42 88 04214 Nuussuaq DMI/GIWS 01-01-1961 31-08-1972 70 03 52 51 2 04216 Ilulissat DMI 01-01-1961 31-08-1992 69 13 51 03 39 04217 Qasigiannguit DMI 01-01-1962 30-06-1980 68 49 51 05 77 <	04209 Upernavik AWS	DMI	30-08-1984	26-09-1995	72	47	56	10	63
04210 Upernavik 08-09-1995 16-08-2004 72 47 56 10 120 04211 Mitt. Upernavik MIT/SAVS 25-10-2000 72 47 56 08 126 04212 Uummannaq DMI 01-01-1961 21-08-1989 70 40 52 07 39 04212 Uummannaq Heli. MIT 23-01-2004 30-06-2006 70 41 52 07 2 04213 Mitt. Qaarsut DMI 23-11-2000 23-10-2005 70 44 52 42 88 04214 Qullitsat DMI/GIWS 01-01-1961 31-08-1972 70 44 52 42 88 04214 Nuussuaq DMI 01-01-1961 31-08-1972 70 41 54 37 27 04216 Ilulissat DMI 01-01-1961 31-08-1992 69 13 51 03 39 04217 Qasigiannguit DMI 01-01-1962 30-06-1980 68 49 51 10 24	04210 Upernavik	514	01-01-1958	28-01-1987	72	47	56	10	63
04212 Uummannaq DMI 01-01-1961 21-08-1989 70 40 52 07 39 04212 Uummannaq Heli. MIT 23-01-2004 30-06-2006 70 41 52 07 2 04213 Mitt. Qaarsut DMI 23-11-2000 23-10-2005 70 44 52 42 88 04214 Quillitsat DMI/GIWS 01-01-1961 31-08-1972 70 03 52 51 2 04216 Ilulissat DMI 01-01-1961 31-08-1972 70 41 54 37 27 04216 Valussuaq DMI 01-01-1961 31-08-1992 69 13 51 03 39 04217 Qasigiannguit DMI 01-01-1962 30-06-1980 68 49 51 05 77 04217 Qasigiannguit Heli. ASIAQ/SAVS 04-04-2004 68 49 51 10 24 04219 Qeqertarsuaq DMI 01-01-1962 30-06-1980 69 14 53 31	04210 Upernavik	DMI	08-09-1995	16-08-2004	72	47	56	10	120
04212 Uummannaq Heli. MIT 23-01-2004 30-06-2006 70 41 52 07 2 04213 Mitt. Qaarsut DMI 23-11-2000 23-10-2005 70 44 52 42 88 04214 Qullitsat DMI/GIWS 01-01-1961 31-08-1972 70 03 52 51 2 04214 Nuussuaq DMI 01-01-1961 31-08-1972 70 03 52 51 2 04216 Ilulissat DMI 01-01-1961 31-08-1992 69 13 51 03 39 04217 Qasigiannguit DMI 01-01-1962 30-06-1980 68 49 51 05 77 04217 Qasigiannguit Heli. ASIAQ/SAVS 04-04-2004 68 49 51 10 24 04219 Qeqertarsuaq DMI 01-01-1962 30-06-1980 69 14 53 31 24 04220 Aasiaat DMI/V98 01-07-2010 69 15 53 32 11	04211 Mitt. Upernavik	MIT/SAVS	25-10-2000		72	47	56	08	126
DMI 23-11-2000 23-10-2005 70 44 52 42 88	04212 Uummannaq	DMI	01-01-1961	21-08-1989	70	40	52	07	39
04213 Mitt. Qaarsut MIT/SAVS 01-02-2006 70 44 52 42 88 04214 Qullitsat DMI/GIWS 01-01-1961 31-08-1972 70 41 54 37 27 04216 Ilulissat DMI 01-01-1961 31-08-1992 69 13 51 03 39 04217 Qasigiannguit DMI 01-01-1962 30-06-1980 68 49 51 05 77 04217 Qasigiannguit Heli. ASIAQ/SAVS 04-04-2004 68 49 51 10 24 04218 Qeqertarsuaq DMI/SAVS 01-07-2010 69 14 53 32 11 04220 Aasiaat DMI/V98 01-01-1958 68 <t< td=""><th>04212 Uummannaq Heli.</th><td>MIT</td><td>23-01-2004</td><td>30-06-2006</td><td>70</td><td>41</td><td>52</td><td>07</td><td>2</td></t<>	04212 Uummannaq Heli.	MIT	23-01-2004	30-06-2006	70	41	52	07	2
MIT/SAVS 01-02-2006 70 44 52 42 88 04214 Qullitsat DMI/GIWS 01-01-1961 31-08-1972 70 03 52 51 2 04214 Nuussuaq DMI 01-01-1961 31-08-1992 69 13 51 03 39 04217 Qasigiannguit DMI 01-01-1962 30-06-1980 68 49 51 05 77 04217 Qasigiannguit Heli. ASIAQ/SAVS 04-04-2004 68 49 51 10 24 04218 Qeqertarsuaq DMI 01-01-1962 30-06-1980 69 14 53 31 24 04219 Qeqertarsuaq Heli. MIT/SAVS 01-07-2010 69 15 53 32 11 04220 Aasiaat DMI/V98 01-01-1958 68 42 52 45 43 04221 Mitt. Ilulissat MIT/SAVS 15-08-1991 69 14 51 04 29 04224 Mitt. Aasiaat MIT/SAVS 1	04040 1414 0	DMI	23-11-2000	23-10-2005	70	44	52	42	88
O4214 Nuussuaq DMI/GIWS 18-09-1982 70 41 54 37 27 04216 Ilulissat DMI 01-01-1961 31-08-1992 69 13 51 03 39 04217 Qasigiannguit DMI 01-01-1962 30-06-1980 68 49 51 05 77 04217 Qasigiannguit Heli. ASIAQ/SAVS 04-04-2004 68 49 51 10 24 04218 Qeqertarsuaq DMI 01-01-1962 30-06-1980 69 14 53 31 24 04219 Qeqertarsuaq Heli. MIT/SAVS 01-07-2010 69 15 53 32 11 04220 Aasiaat DMI/V98 01-01-1958 68 42 52 45 43 04221 Mitt. Ilulissat MIT/SAVS 02-08-1991 69 14 51 04 29 04224 Mitt. Aasiaat MIT/SAVS 02-11-2000 68 43 52 47 23 04230 Sisimiut <th>04213 MITT. Qaarsut</th> <td>MIT/SAVS</td> <td>01-02-2006</td> <td></td> <td>70</td> <td>44</td> <td>52</td> <td>42</td> <td>88</td>	04213 MITT. Qaarsut	MIT/SAVS	01-02-2006		70	44	52	42	88
04214 Nuussuaq 18-09-1982 70 41 54 37 27 04216 Ilulissat DMI 01-01-1961 31-08-1992 69 13 51 03 39 04217 Qasigiannguit DMI 01-01-1962 30-06-1980 68 49 51 05 77 04217 Qasigiannguit Heli. ASIAQ/SAVS 04-04-2004 68 49 51 10 24 04218 Qeqertarsuaq DMI 01-01-1962 30-06-1980 69 14 53 31 24 04219 Qeqertarsuaq Heli. MIT/SAVS 01-07-2010 69 15 53 32 11 04220 Aasiaat DMI/V98 01-01-1958 68 42 52 45 43 04221 Mitt. Ilulissat MIT/SAVS 15-08-1991 69 14 51 04 29 04224 Mitt. Aasiaat MIT/SAVS 02-11-2000 68 43 52 47 23 04230 Sisimiut DMI 01-01-1961 22-06-2001<	04214 Qullitsat	DAMONAG	01-01-1961	31-08-1972	70	03	52	51	2
04217 Qasigiannguit DMI 01-01-1962 30-06-1980 68 49 51 05 77 04217 Qasigiannguit Heli. ASIAQ/SAVS 04-04-2004 68 49 51 10 24 04218 Qeqertarsuaq DMI 01-01-1962 30-06-1980 69 14 53 31 24 04219 Qeqertarsuaq Heli. MIT/SAVS 01-07-2010 69 15 53 32 11 04220 Aasiaat DMI/V98 01-01-1958 68 42 52 45 43 04221 Mitt. Ilulissat MIT/SAVS 15-08-1991 69 14 51 04 29 04224 Mitt. Aasiaat MIT/SAVS 02-11-2000 68 43 52 47 23 04230 Sisimiut DMI 01-01-1961 22-06-2001 66 55 53 40 12 04231 Mitt. Kangerlussuaq DMI/SAVS DMI/SAVS 01-05-1973 31-12-1989 67 00 50 48 50	04214 Nuussuaq	DMI/GIWS	18-09-1982		70	41	54	37	27
04217 Qasigiannguit Heli. ASIAQ/SAVS 04-04-2004 68 49 51 10 24 04218 Qeqertarsuaq DMI 01-01-1962 30-06-1980 69 14 53 31 24 04219 Qeqertarsuaq Heli. MIT/SAVS 01-07-2010 69 15 53 32 11 04220 Aasiaat DMI/V98 01-01-1958 68 42 52 45 43 04221 Mitt. Ilulissat MIT/SAVS 15-08-1991 69 14 51 04 29 04224 Mitt. Aasiaat MIT/SAVS 02-11-2000 68 43 52 47 23 04228 Kitsissut/Attu DMI/GIWS 18-08-1983 67 47 53 58 12 04230 Sisimiut DMI 01-01-1961 22-06-2001 66 55 53 40 12 04231 Mitt. Kangerlussuaq DMI/SAVS DMI/SAVS 01-05-1973 31-12-1989 67 00 50 48 50	04216 Ilulissat	DMI	01-01-1961	31-08-1992	69	13	51	03	39
04218 Qeqertarsuaq DMI 01-01-1962 30-06-1980 69 14 53 31 24 04219 Qeqertarsuaq Heli. MIT/SAVS 01-07-2010 69 15 53 32 11 04220 Aasiaat DMI/V98 01-01-1958 68 42 52 45 43 04221 Mitt. Ilulissat MIT/SAVS 15-08-1991 69 14 51 04 29 04224 Mitt. Aasiaat MIT/SAVS 02-11-2000 68 43 52 47 23 04228 Kitsissut/Attu DMI/GIWS 18-08-1983 67 47 53 58 12 04230 Sisimiut DMI 01-01-1961 22-06-2001 66 55 53 40 12 04231 Mitt. Kangerlussuaq DMI/SAVS DMI/SAVS 01-05-1973 31-12-1989 67 00 50 48 50	04217 Qasigiannguit	DMI	01-01-1962	30-06-1980	68	49	51	05	77
04219 Qeqertarsuaq Heli. MIT/SAVS 01-07-2010 69 15 53 32 11 04220 Aasiaat DMI/V98 01-01-1958 68 42 52 45 43 04221 Mitt. Ilulissat MIT/SAVS 15-08-1991 69 14 51 04 29 04224 Mitt. Aasiaat MIT/SAVS 02-11-2000 68 43 52 47 23 04228 Kitsissut/Attu DMI/GIWS 18-08-1983 67 47 53 58 12 04230 Sisimiut DMI 01-01-1961 22-06-2001 66 55 53 40 12 04231 Mitt. Kangerlussuaq DMI/SAVS DMI/SAVS 01-05-1973 31-12-1989 67 00 50 48 50	04217 Qasigiannguit Heli.	ASIAQ/SAVS	04-04-2004		68	49	51	10	24
04220 Aasiaat DMI/V98 01-01-1958 68 42 52 45 43 04221 Mitt. Ilulissat MIT/SAVS 15-08-1991 69 14 51 04 29 04224 Mitt. Aasiaat MIT/SAVS 02-11-2000 68 43 52 47 23 04228 Kitsissut/Attu DMI/GIWS 18-08-1983 67 47 53 58 12 04230 Sisimiut DMI 01-01-1961 22-06-2001 66 55 53 40 12 04231 Mitt. Kangerlussuaq DMI/SAVS DMI/SAVS 01-05-1973 31-12-1989 67 00 50 48 50	04218 Qeqertarsuaq	DMI	01-01-1962	30-06-1980	69	14	53	31	24
04221 Mitt. Ilulissat MIT/SAVS 15-08-1991 69 14 51 04 29 04224 Mitt. Aasiaat MIT/SAVS 02-11-2000 68 43 52 47 23 04228 Kitsissut/Attu DMI/GIWS 18-08-1983 67 47 53 58 12 04230 Sisimiut DMI 01-01-1961 22-06-2001 66 55 53 40 12 04231 Mitt. Kangerlussuaq DMI/SAVS DMI/SAVS DMI/SAVS 01-05-1973 31-12-1989 67 00 50 48 50	04219 Qeqertarsuaq Heli.	MIT/SAVS	01-07-2010		69	15	53	32	11
04224 Mitt. Aasiaat MIT/SAVS 02-11-2000 68 43 52 47 23 04228 Kitsissut/Attu DMI/GIWS 18-08-1983 67 47 53 58 12 04230 Sisimiut DMI 01-01-1961 22-06-2001 66 55 53 40 12 04231 Mitt. Kangerlussuaq DMI/SAVS DMI/SAVS 01-05-1973 31-12-1989 67 00 50 48 50	04220 Aasiaat	DMI/V98	01-01-1958		68	42	52	45	43
04228 Kitsissut/Attu DMI/GIWS 18-08-1983 67 47 53 58 12 04230 Sisimiut DMI 01-01-1961 22-06-2001 66 55 53 40 12 04231 Mitt. Kangerlussuaq DMI/SAVS 01-05-1973 31-12-1989 67 00 50 48 50	04221 Mitt. Ilulissat	MIT/SAVS	15-08-1991		69	14	51	04	29
04230 Sisimiut DMI 01-01-1961 22-06-2001 66 55 53 40 12 04231 Mitt. Kangerlussuaq DMI/SAVS 01-05-1973 31-12-1989 67 00 50 48 50	04224 Mitt. Aasiaat	MIT/SAVS	02-11-2000		68	43	52	47	23
01-05-1973 31-12-1989 67 00 50 48 50 O4231 Mitt. Kangerlussuaq	04228 Kitsissut/Attu	DMI/GIWS	18-08-1983		67	47	53	58	12
04231 Mitt. Kangerlussuaq DMI/SAVS	04230 Sisimiut	DMI	01-01-1961	22-06-2001	66	55	53	40	12
	04004 1814 1/-	DMUCANIO	01-05-1973	31-12-1989	67	00	50	48	50
	04231 Mitt. Kangeriussuaq	DMI/SAVS	01-01-1990		67	01	50	42	50



Station number and name	Owner/type	Time of o	peration	Latitu	ıde N	Longitu	ıde W	Elevation
		start	stop	degrees	minute	degrees	minute	m.a.s.
04234 Mitt. Sisimiut	MIT/SAVS	28-11-2000		66	57	53	43	10
04235 Dye 1	USAF	13-03-1974	18-09-1989	66	38	52	52	1439
04238 Kangaamiut	DMI	14-09-1966	30-12-1969	65	49	53	19	_
04240 Maniitsoq	DMI	01-01-1961	30-01-1987	65	24	52	52	25
04241 Mitt. Maniitsoq	MIT/SAVS	06-12-2000		65	25	52	56	28
04242 Sioralik	DMI/GIWS	16-06-1983		65	01	52	33	14
04246 Atammik	DMI	14-02-1966	30-12-1969	64	48	52	09	_
04247 Qoornoq	DMI	03-01-1966	31-12-1969	64	32	51	03	_
04248 Kapisillit	DMI	26-01-1966	30-12-1969	64	25	50	18	_
04250 Nuuk	DMI/V98	01-01-1958	31-08-1991	64	10	51	45	54
04250 Nuuk	Divii/ v 90	01-09-1991		64	10	51	45	80
04251 Kitsissut	DMI	01-01-1961	31-12-1973	64	02	52	05	19
04252 Kangerluarsoruseq	DMI	02-01-1961	31-08-1973	63	42	51	33	10
04253 Ukiivik	DMI/GIWS	20-06-1982		62	34	50	25	22
04254 Qeqertarsuatsiaat	DMI	17-01-1967	30-12-1969	63	05	50	41	_
04254 Mitt. Nuuk	MIT/SAVS	01-11-2000		64	12	51	41	86
04260 Paamiut	DMI	01-01-1958	21-09-1992	62	00	49	43	15
04260 Paamiut Heliport	DMI	22-09-1992	06-12-2007	62	00	49	40	13
04260 Mitt. Paamiut	MIT/SAVS	07-12-2007		62	01	49	40	36
04261 Kangilinnguit	DMI	01-01-1961	01-09-1974	61	13	48	07	27
04201 Rungminguit	DIVII	01-01-1981	19-09-1997	61	14	48	06	35
04263 Arsuk	DMI	01-08-1964	30-12-1969	61	11	48	27	_
04264 Narsalik	DMI	23-11-1966	30-12-1969	61	39	49	22	_
04266 Nunarsuit	DMI/GIWS	22-07-1981		60	46	48	27	33
04270 Mitt. Narsarsuaq	MIT/SAVS	01-01-1961		61	10	45	25	27
04271 Narsarsuaq Radisonde	DMI/V98	25-09-2012		61	09	45	26	4
04272 Qaqortoq	DMI/V98	01-01-1961		60	43	46	03	32
04273 Qaqortoq Heliport	MIT/SAVS	17-03-2004		60	43	46	02	18
04274 Qassimiut	DMI	08-04-1964	30-12-1969	60	48	47	06	_
04280 Narsaq	DMI	01-01-1958	31-12-1969	60	54	45	58	30
04280 Narsaq Heliport	ASIAQ/SAVS	10-03-2005		60	55	46	03	25
04282 Alluitsup PAA Helip.	MIT	07-08-2006	31-01-2011	60	28	45	35	23
04283 Nanortalik	DMI	02-01-1961	31-10-1985	60	80	45	13	21
04283 Nanortalik Heliport	ASIAQ/SAVS	10-03-2005		60	80	45	14	5
04285 Angissoq	DMI/GIWS	01-01-1964	28-12-1973	59	59	45	80	20



Station number and name	Owner/type	Time of o	peration	Latitu	ıde N	Longit	ude W	Elevation
		start	stop	degrees	minute	degrees	minute	m.a.s.
		22-07-1981		59	59	45	80	20
04296 Noveca Kuiallaa	DMI	01-01-1971	31-12-1973	59	58	44	03	_
04286 Narsaq Kujalleq	DMI	01-03-1982	31-12-1983	59	58	44	03	_
04301 Kap Morris Jesup	DMI/GIWS	16-07-1980		83	39	33	22	4
04305 Kap Harald Moltke	DMI	24-08-1983	17-07-1991	82	09	29	55	4
04310 Station Nord	DMI	01-01-1961	09-07-2007	81	36	16	39	36
04312 Station Nord AWS	DMI/GIWS	26-07-1985		81	36	16	40	34
04313 Henrik Krøyer Holme	DMI/GIWS	01-07-1985		80	39	13	43	10
04320 Danmarkshavn	DMI/V98	01-01-1958		76	46	18	40	11
04220 Danaharra	DMI/ONAC	01-01-1958	31-07-1975	74	18	20	13	12
04330 Daneborg	DMI/GIWS	04-01-1979		74	18	20	13	44
04338 Mestersvig	SLV	01-01-1961	25-10-1985	72	15	23	54	16
0.4220 létagraphica armité	DMIA/09	01-11-1980	16-08-2005	70	29	21	57	65
04339 Ittoqqortoormiit	DMI/V98	17-08-2005		70	29	21	57	70
04340 Uunarteq	DMI	01-01-1958	31-10-1980	70	25	21	58	42
04340 Ounarteq	DIVII	05-09-1985	10-06-1990	70	25	21	58	41
04341 Mitt. Nerlerit Inaat	MIT/SAVS	26-05-2002		70	45	22	39	13
04345 Jameson Land	DMI	11-02-1985	18-09-1989	71	11	23	37	261
04350 Aputiteeq	DMI	01-01-1958	09-02-1987	67	47	32	18	20
04351 Aputiteeq	DMI/GIWS	31-01-1987		67	47	32	18	13
04352 Aputiteeq	DMI	18-06-1980	08-04-1982	67	47	32	18	13
04360 Tasiilaq		01-01-1958	31-03-1982	65	36	37	38	36
	DMI/V98	01-04-1982	14-08-2005	65	36	37	37	50
		15-08-2005		65	36	37	37	53
04361 Mitt. Kulusuk	MIT/SAVS	28-11-2000		65	35	37	09	35
04365 DYE 4	USAF	24-01-1974	20-05-1991	65	31	37	10	329
04368 Orsuiagssuaq	LORAN STATION	13-09-1971	31-12-1973	65	29	38	53	71
04373 Ikermit	DMI/GIWS	01-11-1986		64	47	40	18	85
04380 Timmiarmiut	DMI/GTO (TELE)	01-01-1958	30-06-1979	62	32	42	08	10
04381 Ikermiuarsuk	DMI	06-12-1979	29-11-1989	61	56	42	04	39
04382 Ikermiuarsuk	DMI/GIWS	18-06-1980		61	56	42	04	39
04385 Qulleq	LORAN STATION	01-05-1962	31-12-1973	61	32	42	14	157
04390 Ikerasassuaq	DMI/V98	01-01-1958	09-10-1980	60	02	43	07	75
		14-05-1981	30-06-1992	60	03	43	10	26



Station number and name	Owner/type	Time of o	peration	Latitu	de N	Longitude W		Elevation
		start	stop	degrees	minute	degrees	minute	m.a.s.
		01-07-1992		60	03	43	10	88
04410 Renland	DMI	23-09-1987	15-07-1988	71	30	26	32	2320
04415 Summit	DMI	02-01-1991	15-06-1994	72	35	37	38	3250
04416 Summit	DMI/ARGOS	04-11-1997	08-12-2020	72	35	38	27	3202
04419 Summit Tower	NOAA	01-01-2018		72	34	38	27	3209
04465 DYE 2	USAF	25-01-1974	18-08-1988	66	29	46	17	2332
04475 DYE 3	USAF	24-01-1974	18-09-1989	65	11	43	50	2652
04495 Ikerasassuaq	DMI	01-10-1980	22-05-1981	60	02	43	07	26
34231 Mitt. Kangerlussuaq	DMI/Hellman	01-01-2017		67	01	50	42	50
34234 Mitt. Sisimiut	DMI/Hellman	01-12-2004		66	57	53	43	10
34250 Nuuk	DMI/Hellman	02-02-1999	01-09-2012	64	11	51	44	54
34270 Narsarsuaq	DMI/Hellman	22-01-2009		61	10	45	25	26
34310 Station Nord	DMI/Hellman	01-02-2008		81	36	16	40	36
34320 Danmarkshavn	DMI/Hellman	01-01-2009		76	46	18	40	11
34339 Ittoqqortoormiit	DMI/Hellman	01-09-2014		70	29	21	57	65